Rappahannock

NAME OF CLAIMANT

#193 - Jenkins, Fannie E.

39금 Number of Acres:

Location: Jenkins Hollow touches Park line at Position 541.

ds: It is 12 miles over rough roads to the Lee Highway at Estes Mill and thence 15 miles to Luray, the nearest shipping point. Roads:

Soil: The soil is a sandy loam of good depth and fertility but rocky. There are large rock outcrops on the north side. The slopes are steep and exposures is to the south and north.

tory of Tract and condition of timber: The tract has been cut over at various times, the last in 1926, and there is no merchantable timber. There has been little fire. Part of the cleared land has been worn out and has eroded badly. The rest is in fair shape. History of Tract and condition of timber:

Log house, 6 room, $l^{\frac{1}{2}}$ story, weather boarded, shingle roof; Improvements: meat house, frame, new shingle roof; Corn crib, new shingle roof; Stable, and two sheds-log, shingle roof; house, 4 rooms, 1 story, frame; stone foundation, brick chimney, good roof; Granary-frame, board roof; Acreage and value of types:

Types	Acreage	Value per acre		Total Value	
Slope:	20 <u>1</u>	@	\$3.00	\$61.50	
Cove:					
Grazing Land:	15	@	9.00	135.00	
Cultivated Land:	<u>. 4</u> 39 ¹ /2	@	12.00	48.00 \$244.50	
Orchard:					

Minerals:

Value of Land: \$ 244.50

Value of Improvements: \$ 700.00

Value of Orchard: \$

Value of Minerals: \$

Value of Timber: \$ 15.00

Value of Wood: \$

Value per acre for tract: \$ 24.29

Incidental damages arising from the taking of this tract: \$

NONE

Fro. H. Ben CLERK

700.00

15.00 \$959.50

Claim of Fannie E.Jenkins

03

In the Circuit Court of <u>Rappahannock</u>____County, Virginia, No._149_, At Law. The State Commission on Conservation and Development of the State of Virginia, Petitioner, vs. Clifton Aylor et als and 37400 acres

Setfor 28

more or less, of land in Rappahannock _____County, Virginia, Defendants. The undersigned, in answer to the petition of the State Commission on Conservation and Development of the State of Virginia, and in response to the notice of condemnation awarded upon the filing of said petition and published in accordance with the order of the Circuit Court of____Rappahannock County, Virginia, asks leave of the Court to file this as his answer to said petition and to said notice.

My name is___Fannie E.Jenkins

My Post Office Address is ____ Sperryville, Va.

I claim a right, title, estate or interest in a tract or parcel of land within the area sought to be condemned, containing about $39\frac{1}{2}$ _____acres, on which there are the following buildings and improvements: 1 - 6 room dwelling and 1 - 4 room

dwelling, 2 meat house, corn house, spring house, hen house

and very good stable.

This land is located about___2____miles from_____Sperryville____Virginia, in the Piedmont _____ Magisterial District of said County.

I claim the following right, title, estate or interest in the tract or parcel of land described above: (In this space claimant should say whether he is sole owner or joint owner, and if joint owner give names of the joint owners. If claimant is not sole or joint owner, he should set out exactly what right, title, estate or interest he has in or to the tract or parcel of land described above).

C	-	1	-		~	137		~	-	
C	U	L	C		0	W	11	E	L	
-		-	-	-		-				-

The land owners adjacent to the above described tract or parcel of land are as follows:

North____Hettie M.Jenkins

Martha B.Horton or Whorton South__

East _____ Martha B. Wharton

Joe Atkins West__

this____19

I acquired my right, title, estate or interest to this property about the year_1905 _____ in the following manner:

By inheritance from my fathers estate (Henry Jenkins)

I claim that the total value of this tract or parcel of land with the improvements there-in and to this tract or parcel of land with the improvements thereon is \$ 2000.00

I am the owner of_____acres of land adjoining the above described tract or parcel of land but lying outside the Park area, which I claim will be damaged by the proposed condemnation of lands within the Park area, to the extent of \$__

(In the space below should be set out any additional statements or information as to this claim which claimant desires to make; and if practicable he should also insert here a description of the tract or parcel of land by metes and bounds).

Remarks: _____

----- (Continue remarks if necessary on the back). Juday Juday Wade Jukens, agt. of_August marts

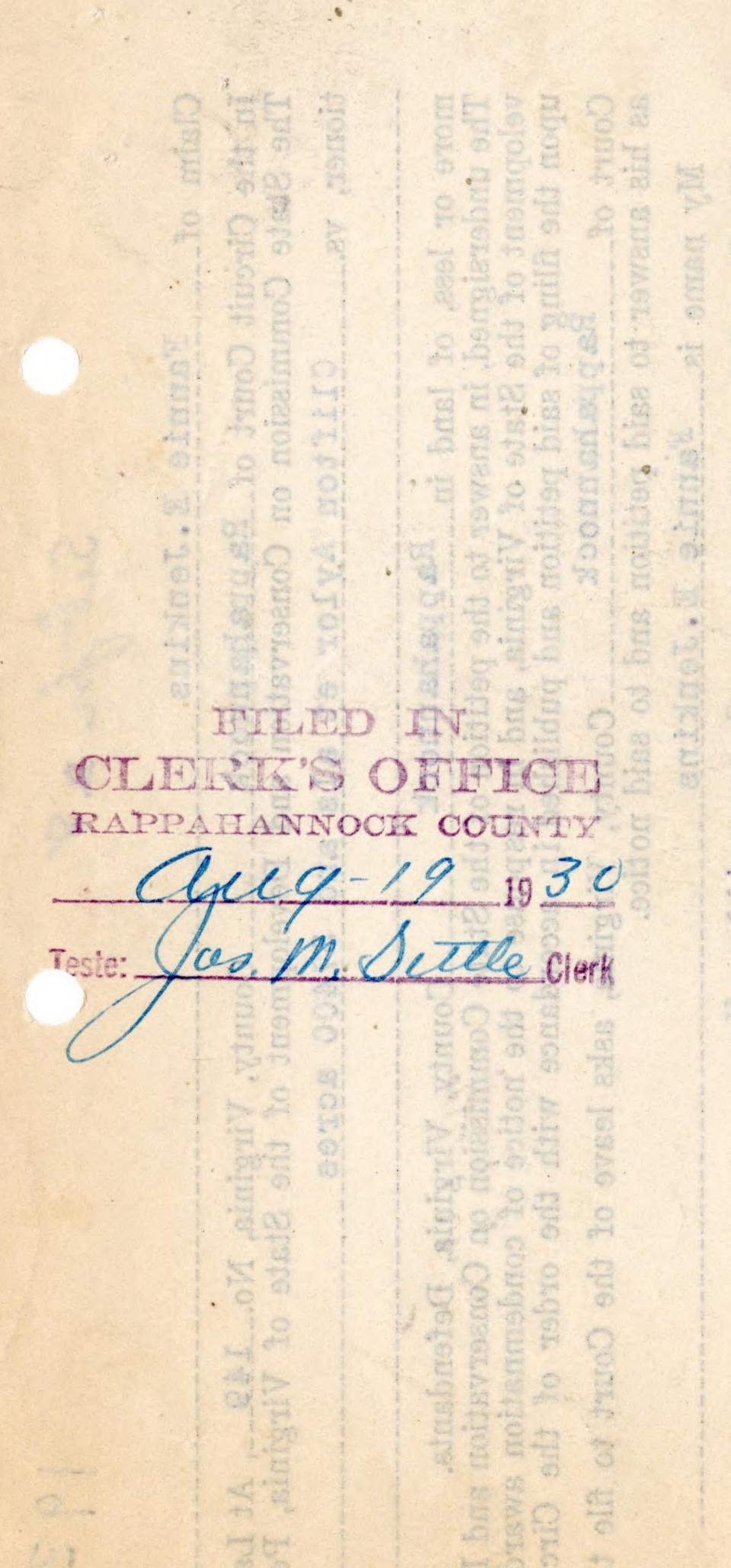
_____day of ____August

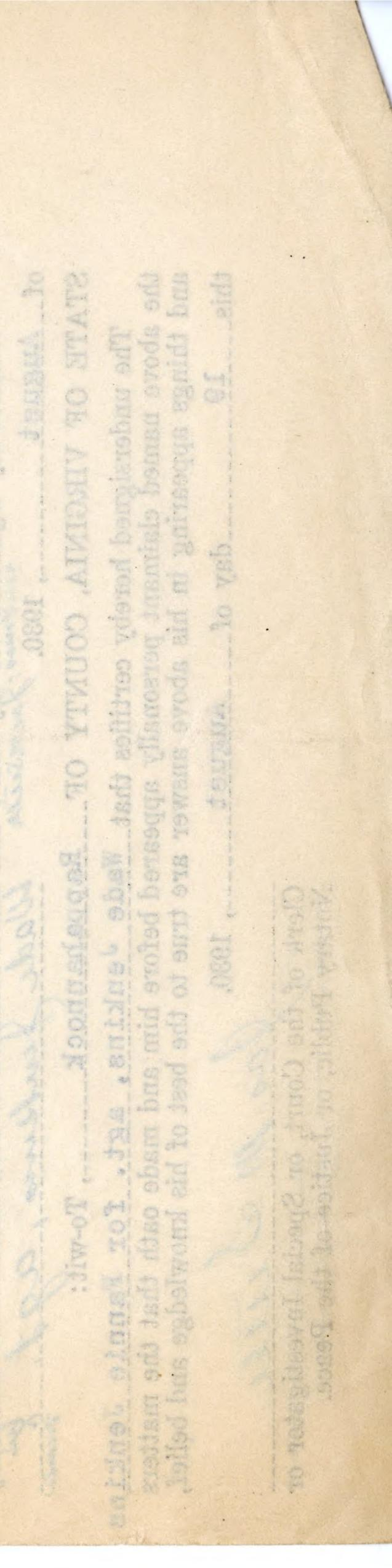
The undersigned hereby certifies that Wade Jenkins, agt. for Fannie Jenkins the above named claimant personally appeared before him and made oath that the matters and things appearing in his above answer are true to the best of his knowledge and belief,

> ----, 1930. Jas. M. Suile Clerk of the Court, or Special Investigator or Notary Public, or Justice of the Peace.

CLAIM OF

FANNIE E. JENKINS





District; Piedmont County: Rappahanncek

#193 - Jenkins, Fannie E.

Acreage Claimed:	Assessed 39g Deed 39g
Value Claimed:	Assessed \$59.00 Consideration inheritance.
Location:	Jenkins Hollow touches Park Line at position 541.
Incumbrances, counter	claims, laps, etc.: None known.
Roads:	It is is miles overrough roads to the Lee High-
All the production of the second data	way at Estes Mill and thence 15 miles to Luray,
	the nearest shipping point.
Soil:	The soil is a sandy loam of good depth and fertility
OCTT.	but rocky. Thee are large rock out-crops on the
	north side. The slopes are steep and exposure is
	to the south and north.
History of tract and	condition of timber: The tract has been cut over
	at various times, the last in 1926, and there is
	no merchantable timber. There has been little
	fire. Part of the cleared land has been worn out
	and has eroded badly. The rest is in fair shape. The improvements consist of the following:
and and have been and the second	The improvements consist of the following:
Histery	Houselog, 14 x 36, 12 story, 6 room, weather
and the second se	Derded, shingle roor
	Meat houseframe, 8 x 10, new shingle roof 25.
	Corn crib 8 x 14, new shingle roof 25.
	Hen house 10 x 12, shingle roof 10.
	Stable log, 10 x 20, 2 sheds, shingle roof 50.
	House frame, 18 x 20, 1-story, 4 gooms,
	stone foundation, brick chimney, good roof 200.
	Granaryframe, 10 x 12, board roof 25.
	Hen house log, 9 x 12, shake roof& 15.
	101 1010 10g, C 1 10, Shano 1001
	Orchard : There are about twenty old neblected
	apple trees around the house. Their value is
	included in that of the house.
	THETHING IN SUME OF SHE HOUSE.

Acreage and	value of tract by types:	Value per acre	Total Value
Type Slope Restocking	Acreage 25 2	\$3.00 6.00	\$75.00
Grazing Tillable Total value	of land \$265.00	10.00	130.00 48.00 \$265.00
	of improvements 700.00 of tract \$965.00		

all becaut her been

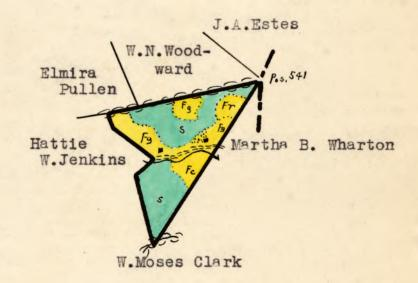
-

....

Coun : Rappahannock District: Piedmont

#193 - Jenkins, Fannie E.

N



	LEGEND:
Cove	Orchard
Slope	Grazing Land
Ridge	Tillable Land
	Fields restocking
Scale	- 1" = 20 chains