NAME OF CLAIMANT

RAPPAHANNOCK COUNTY

#129 - Jenkins, A. Frank

Number of Acres: 39

Location: -- Frazier Run, below School

Roads: --County road just across creek. 5 miles to Highway, thence 17 miles to Luray.

Soil: Fairly good but very rocky. No fire lately. Slopes gentle and moderate. Exposure to Northwest.

History of Tract and condition of timber: Fields have been tended in each end of tract. Timber has been repeatedly cut and no merchantable is left.

Improvements:

One old abandoned house of no value.

Acreage and value of t	types:	4			
Types	Acreage		Value per acre	Total Value	
Ridge:					
Slope:	16	@	\$3.00	\$48.00	
Cove:	12	@	4.50	54.00	
Grazing Land:					
Fields Restocking:					
Cultivated Land:	11	@	8.00	88.00	
Orchard:	39			0100 . 00	
Minerals:					
Value of Land: \$ 190	00.00				
Value of Improvements	: \$				
Value of Orchard: \$	4				
Value of Minerals: \$					
Value of Fruit: \$			R		
Value of Timber: \$					
Value of Wood: \$					
Value per acre for trac	ct: \$ 4.87				
Incidental damages arising from the taking of this tract: \$ None.					
			The When	CLERK	
		Contract of the second second			

trank Claim of. In the Circuit Court of Tapan. __County, Virginia, No.____, At Law. The State Commission on Conservation and Development of the State of Virginia, Petitioner, vs. Clipton aylor it als mid 34.700 acres more or less, of land in_______County, Virginia, Defendants. The undersigned, in answer to the petition of the State Commission on Conservation and Development of the State of Virginia, and in response to the notice of condemnation awarded upon the filing of said petition and published in accordance with the order of the Circuit Court of Jappk. --County, Virginia, asks leave of the Court to file this as his answer to said petition and to said notice. a trank Henfus My name is_____ I claim a right, title, estate or interest in a tract or parcel of land within the area sought 5^2 ____acres, on which there are the following to be condemned, containing about__ buildings and improvements:_____

This land is located about _____ miles from Juny like _____ Virginia, in the us manh Magisterial District of said County.

I claim the following right, title, estate or interest in the tract or parcel of land described above: (In this space claimant should say whether he is sole owner or joint owner, and if joint owner give names of the joint owners. If claimant is not sole or joint owner, he should set out exactly what right, title, estate or interest he has in or to the tract or parcel of land described above).

The land owners adjacent to the above described tract or parcel of land are as follows: B. Bauen. North____ _____ South Lee Frazier -East Lee 11 & M. Boren. Bernard Bot West__ I acquired my right, title, estate or interest to this property about the year 1925 in the following manner:

In herted from foth is Estate + by deed from heis andrew Jackson Jenkins. I claim that the total value of this tract or parcel of land with the improvements thereon is $\frac{500}{100}$. I claim that the total value of my right, title, estate or interest, in and to this tract or parcel of land with the improvements thereon is $\frac{5002}{2}$

I am the owner of______acres of land adjoining the above described tract or parcel of land but lying outside the Park area, which I claim will be damaged by the proposed condemnation of lands within the Park area, to the extent of \$_

(In the space below should be set out any additional statements or information as to this claim which claimant desires to make; and if practicable he should also insert here a description of the tract or parcel of land by metes and bounds). Remarks: This trach has some Very Jer!

_(Continue remarks if necessary on the back). Witness my signature (or my name and mark attached hereto) this______ _____day Na____, 1930. 1. HAank Lakars of__ STATE OF VIRGINIA, COUNTY .--. To-wit: OF.

The undersigned hereby certifies that U. Hank fulling. the above named claimant personally appeared before him and made oath that the matters and things appearing in his above answer are true to the best of his knowledge and belief, May _day of___ this_ __, 1930

> Clerk of the Court, or Special Investigator or Notary Public, or Justice of the Peace.

In the Circuit Court of <u>*Iappa*</u>. County, Virginia, No. At Law. The State Commission on Conservation and Development of the State of Virginia, Petitioner, vs. <u>*Chapter appa*</u> *appa appa*

more or less, of land in <u>124666</u> <u>County</u>, Virginia, Defendants. The undersigned, in answer to the petition of the State Commission on Conservation and Development of the State of Virginia, and in response to the notice of condemnation awarded upon the filing of said petition and published in accordance with the order of the Circuit Court of <u>Court of Look</u> county, Virginia, asks leave of the Court to file this as his answer to said petition and to said notice.

My name is <u>A. Trand Jew Mush</u> My Post Office Address is <u>ON Lass (et a</u>)

buildings and improvements:

All That was

andrew Haskesy Jundaris.

- Dear think and and

Claim of.

South_

I claim a right, title, estate or interest in a tract or parcel of land within the area sought to be condemned, containing about ______action acres, on which there are the following

This land is located about ______ miles from CO / Merry Color -_____ Virginia, in the Lee Marrie Magisterial District of said County.

I claim the following right, title, estate or interest in the tract or parcel of land described above: (In this space claimant should say whether he is sole owner or joint owner, and if joint owner give names of the joint owners. If claimant is not sole or joint owner, he should set out exactly what right, title, estate or interest he has in or to the tract or parcel of land described above).

The land owners adjacent to the above described tract or parcel of land are as follows: North

West______ August Bolling

I acquired my right, title, estate or interest to this property about the year 1945 in the following manner:

I claim that the total value of this tract or parcel of land with the improvements thereon is \$ 5000 is tract or parcel of land with the total value of my right, title, estate or interest, in and to this tract or parcel of land with the improvements thereon is \$ 5000 is I am the owner of ________ acres of land adjoining the above described tract or parcel of land but lying outside the Park area, which I claim will be damaged by the pro-

posed condemnation of lands within the Park area, to the extent of \$ (In the space below should be set out any additional statements or information as to this claim which claimant desires to make; and if practicable he should also insert here a description of the tract or parcel of land by metes and bounds). Remarks:

Witness my signature (or my name and mark attached hereto) this_____day

County: Rappahannock District: Piedmont

#129-Jenkins, Frank

Acreage Claimed:

Value Claimed:

Location: Fragier Run, below school.

Incumbrances, counter claims or laps: None known

Soil: Fairly good but very rocky. No fire lately. Slopes gentle and moderate. Exposure to northwest.

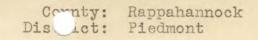
Roads: _____ County road just across creek. 5 miles to Highway, thence 17 miles to Luray.

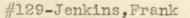
History of tract and condition of timber: Fields have been tended in each end of tract. Timber has been repeatedly cut and no merchantable is left.

Improvements: Consist of an old abandoned house of no value.

Value of land by Types:

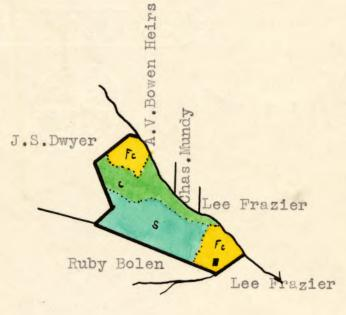
Type:	Acreage:	Value Per A.	Total Value
Slope Cove F c	16 12 11 39	\$3.00 4.50 7.00	\$48.00 54.00 77.00 \$179.00






N

.





-

REPORT ON THE ACREAGE of the Frznk Jenkins Tract #129.

-

The only record we find of any conveyance to Frank Jenkins gives him 31 acres, without any description. I have mapped his tract from the calls of adjoining tracts and computed the acreage to be 39, and this is covered by the State's report.

W.M. Sloan

W. N. Sloan Chief Engineer, Park Service

" 21 " 21 " 22"

21 acus in hirited from fither andrew J. Jenthis + baught other wit enast. from heirs -