Rappahannock County Wakefield District

## NAME OF CLAIMANT

#42a - Deatherage, Emma, Lucy, Nina & Ora

Number of Acres: 7

Location: Battle Run at positions 75-76

Roads: A woods road leads off a mile to the County road, and then it is three miles to Flint Hill an the State Highway. Thence it is 13 miles to Front Royal, the nearest shipping point.

Soil: The soil is a rich sandy loam with some large rocks. The slopes are very gentle.

History of Tract and condition of timber: The timber has been cut over at various times. There has been little fire damage recently.

Timber: There is a good stand of poplar, and red, white and chestnut oak with Erees 30" DBH. 11 M. Poplar, 7 M. Red Oak, 5 M. White Oak, 4 M. Chestnut Oak, and 2 cords of Locust.

Improvements: None

Acreage and value of types:			
Types A	creage	Value per acre	Total Value
Slope:		-	
Cove:	7	@ \$5.00	35.00
Grazing Land:			
Cultivated Land:			1.1
Orchard:		· * ·	
Minerals:		Sec. a.	
Value of Land: \$35.00 Value of Improvements: \$	**		
Value of Orchard: \$			
Value of Minerals: \$			
Value of Timber: \$ 139,00			\$139.00
Value of Wood: \$			\$174.00
Value per acre for tract: \$ 2	24.86		

Incidental damages arising from the taking of this tract: \$ NONE

To. W. Stor CLERK

Claim of Emme Lingy him & Ora Dealferinge In the Circuit Court of No por man no Conty, Virginia, No. 149, At Law. The State Commission on Conservation and Development of the State of Virginia, Petitioner, vs. blipton aylor et als and 37400 actes

enners

42-42a-42b

more or less, of land in Jak hahan Neg L\_County, Virginia, Defendants. The undersigned, in answer to the petition of the State Commission on Conservation and Development of the State of Virginia, and in response to the notice of condemnation awarded upon the filing of said petition and published in accordance with the order of the Circuit Court of Antohom work\_County, Virginia, asks leave of the Court to file this as his answer to said petition and to said notice.

My name is Emmie, Lucy, nina + ara Deatherage My Post Office Address is flink Hite Hite. Kingenvin-I claim a right, title, estate or interest in a tract or parcel of land within the area sought to be condemned, containing about 222 acres, on which there are the following buildings and improvements:\_.

the Locale Lieb Magisterial District of said County.

I claim the following right, title, estate or interest in the tract or parcel of land described above: (In this space claimant should say whether he is sole owner or joint owner, and if joint owner give names of the joint owners. If claimant is not sole or joint owner, he should set out exactly what right, title, estate or interest he has in or to the tract or parcel of land described above). Soint owners - " Emme Linge hora hora

The land owners adjacent to the above described tract or parcel of land are as follows: North my Partiney South\_ most Deather ac East\_ nov miller West\_how Foster

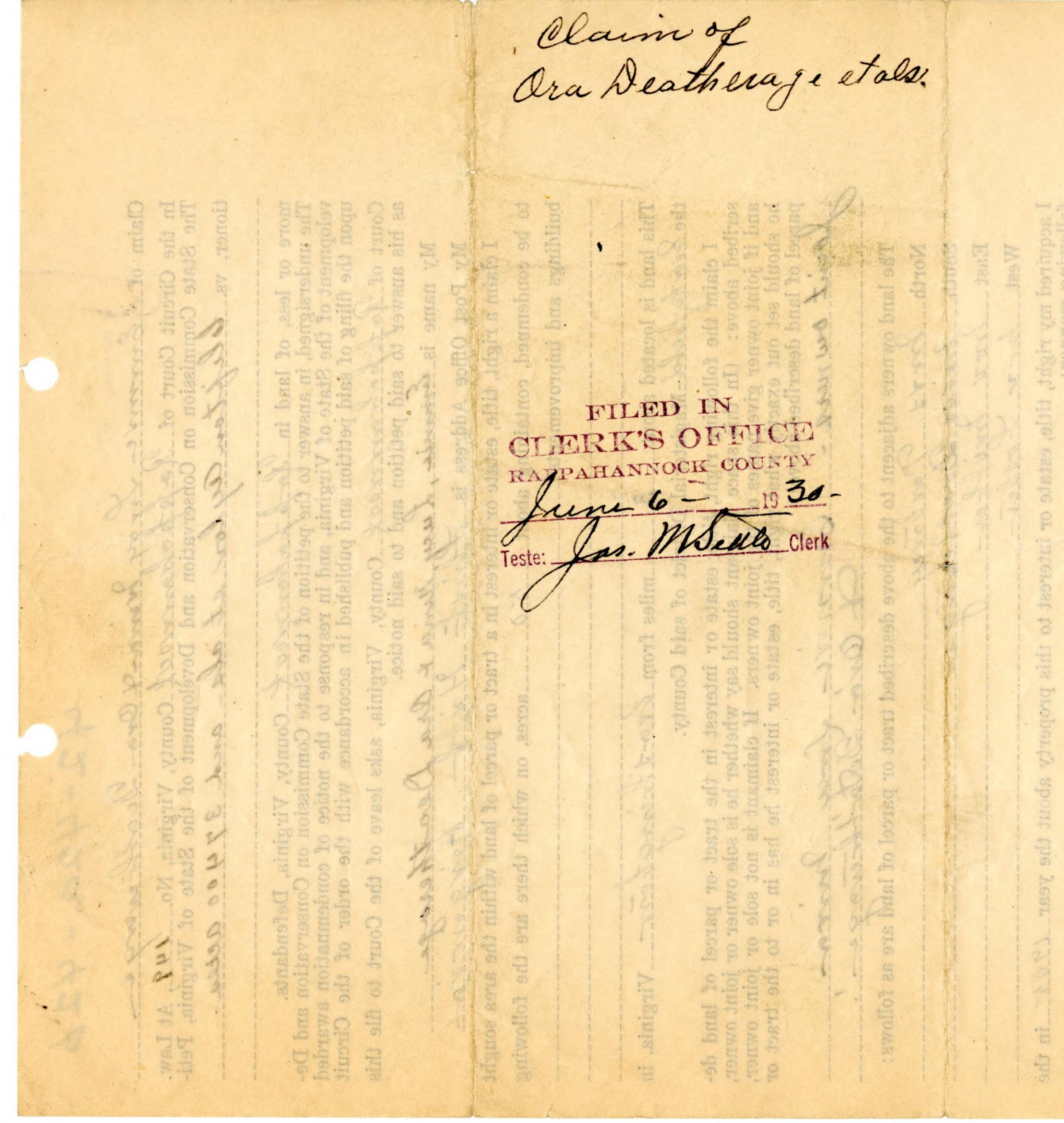
I acquired my right, title, estate or interest to this property about the year\_1901\_in the following manner: By in herrbance

I claim that the total value of this tract or parcel of land with the improvements thereon is \$ 23- fer gene. I claim that the total value of my right, title, estate or interest, in and to this tract or parcel of land with the improvements thereon is \$21 here acre. parcel of land but lying outside the Park area, which I claim will be damaged by the proposed condemnation of lands within the Park area, to the extent of \$\_2000 (In the space below should be set out any additional statements or information as to this claim which claimant desires to make; and if practicable he should also insert here a description of the tract or parcel of land by metes and bounds).

Remarks:

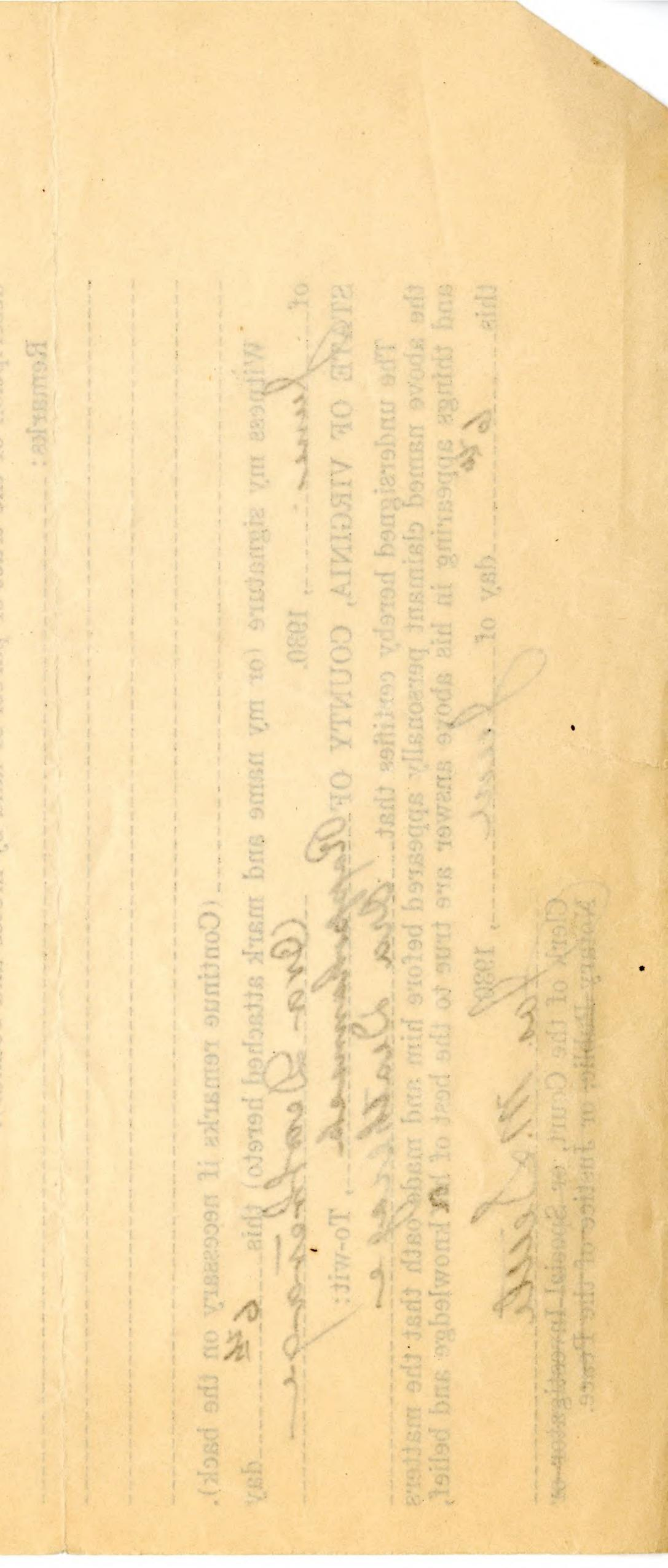
\_\_\_\_\_(Continue remarks if necessary on the back). Witness my signature (or my name and mark attached hereto) this\_\_\_\_6 $\frac{44}{4}$ \_\_\_\_day Ora Deatherage .\_\_\_, 1930. of\_\_\_ une: STATE OF VIRGINIA, COUNTY OF Clappohannek. To-wit:

The undersigned hereby certifies that and Destherage the above named claimant personally appeared before him and made oath that the matters and things appearing in his above answer are true to the best of hix knowledge and belief, this 6th day of fun Clerk of the Court, or Special Investigator Notary-Public, or Justice of the Peace.



Claim of Ora Deatherage etals.

A.



Claim of Emme Lingy him & Ora Dealferinge In the Circuit Court of No por man no Conty, Virginia, No. 149, At Law. The State Commission on Conservation and Development of the State of Virginia, Petitioner, vs. blipton aylor et als and 37400 actes

enners

42-42a-42b

more or less, of land in Jak hahan Neg L\_County, Virginia, Defendants. The undersigned, in answer to the petition of the State Commission on Conservation and Development of the State of Virginia, and in response to the notice of condemnation awarded upon the filing of said petition and published in accordance with the order of the Circuit Court of Antohom work\_County, Virginia, asks leave of the Court to file this as his answer to said petition and to said notice.

My name is Emmie, Lucy, nina + ara Deatherage My Post Office Address is flink Hite Hite. Kingenvin-I claim a right, title, estate or interest in a tract or parcel of land within the area sought to be condemned, containing about 222 acres, on which there are the following buildings and improvements:\_.

the Locale Lieb Magisterial District of said County.

I claim the following right, title, estate or interest in the tract or parcel of land described above: (In this space claimant should say whether he is sole owner or joint owner, and if joint owner give names of the joint owners. If claimant is not sole or joint owner, he should set out exactly what right, title, estate or interest he has in or to the tract or parcel of land described above). Soint owners - " Emme Linge hora hora

The land owners adjacent to the above described tract or parcel of land are as follows: North my Partiney South\_ most Deather ac East\_ nov miller West\_how Foster


I acquired my right, title, estate or interest to this property about the year\_1901\_in the following manner: By in herrbance

I claim that the total value of this tract or parcel of land with the improvements thereon is \$ 23- fer gene. I claim that the total value of my right, title, estate or interest, in and to this tract or parcel of land with the improvements thereon is \$21 here acre. parcel of land but lying outside the Park area, which I claim will be damaged by the proposed condemnation of lands within the Park area, to the extent of \$\_2000 (In the space below should be set out any additional statements or information as to this claim which claimant desires to make; and if practicable he should also insert here a description of the tract or parcel of land by metes and bounds).

Remarks:

\_\_\_\_\_(Continue remarks if necessary on the back). Witness my signature (or my name and mark attached hereto) this\_\_\_\_6 $\frac{44}{4}$ \_\_\_\_day Ora Deatherage .\_\_\_, 1930. of\_\_\_ une: STATE OF VIRGINIA, COUNTY OF Clappohannek. To-wit:

The undersigned hereby certifies that and Destherage the above named claimant personally appeared before him and made oath that the matters and things appearing in his above answer are true to the best of hix knowledge and belief, this 6th day of fun Clerk of the Court, or Special Investigator Notary-Public, or Justice of the Peace.



Claim of Ora Deatherage etals.

A.

